2008 BART Station Profile Study Station Profiles – Home Origin Maps

Station Profiles - Home Origin Maps

The following station maps depict home origin locations of weekday BART customers who travel to the station from home. The maps are based on data from BART's 2008 Station Profile Study. The report text and data tables are available in a separate PDF file at www.bart.gov/profile.

The points on each map are color coded by mode of access to the BART station. The points are weighted to reflect average weekday ridership at the station. For example, an origin point with a weight of seven will appear on the map as seven points, randomly dispersed around the actual point of origin. Note that the number of trips may be underrepresented in cases where multiple trips originate at the same location. Refer to *Appendix B* of the 2008 Station Profile Study report for geocoding details.

List of station-level maps in this file

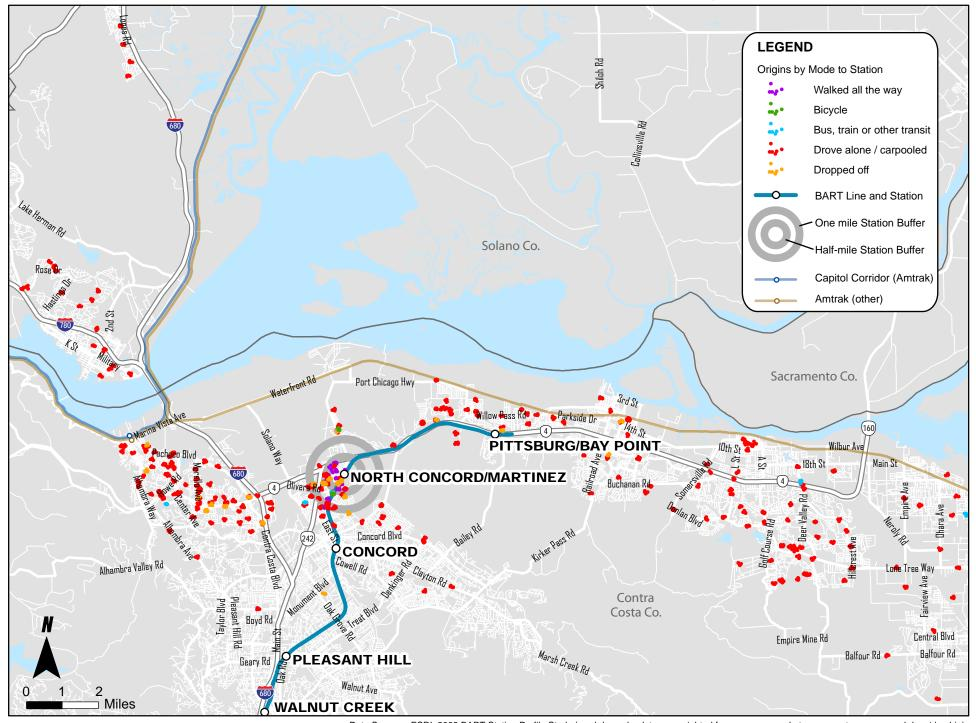
- 1. North Concord / Martinez: Home Locations by Mode
- 2. North Berkeley: Home Locations by Mode
- 3. Orinda: Home Locations by Mode
- 4. Pittsburg / Bay Point: Home Locations by Mode
- 5. Pleasant Hill: Home Locations by Mode
- 6. Powell St.: Home Locations by Mode
- 7. Richmond: Home Locations by Mode
- 8. Rockridge: Home Locations by Mode
- 9. San Bruno: Home Locations by Mode
- 10. San Leandro: Home Locations by Mode
- 11. South Hayward: Home Locations by Mode
- 12. South San Francisco: Home Locations by Mode
- 13. Union City: Home Locations by Mode
- 14. Walnut Creek: Home Locations by Mode
- 15. West Oakland: Home Locations by Mode

Note that a home origin map is not available for the San Francisco International Airport (SFO) Station due to a small sample size of home origin trips at this station.

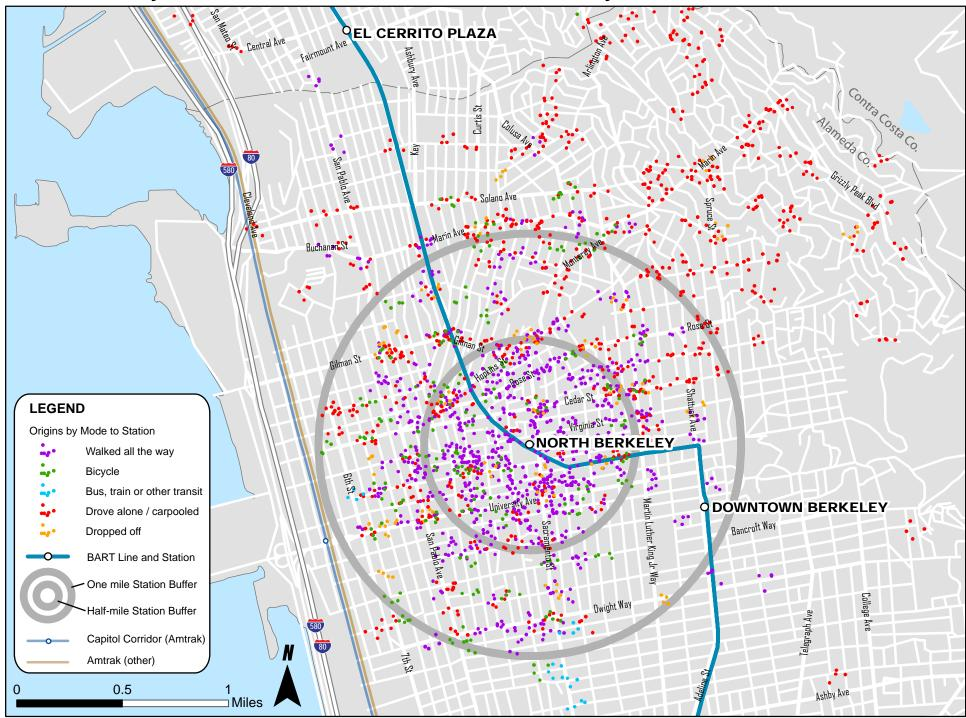
Home origin maps for other BART stations are available in separate PDF files (in alphabetical order) at www.bart.gov/profile. Non-home origin maps for selected stations and systemwide maps are also available.

All Station Profile Study maps within this file were created by Nelson Nygaard.

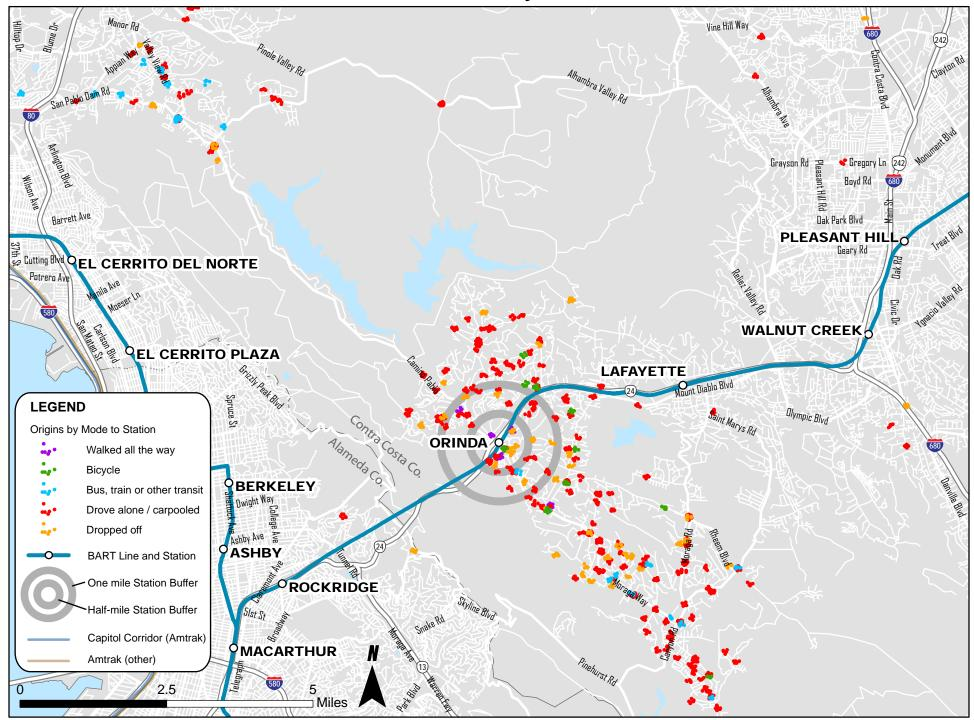
North Concord / Martinez Station: Home Locations of BART Riders by Mode



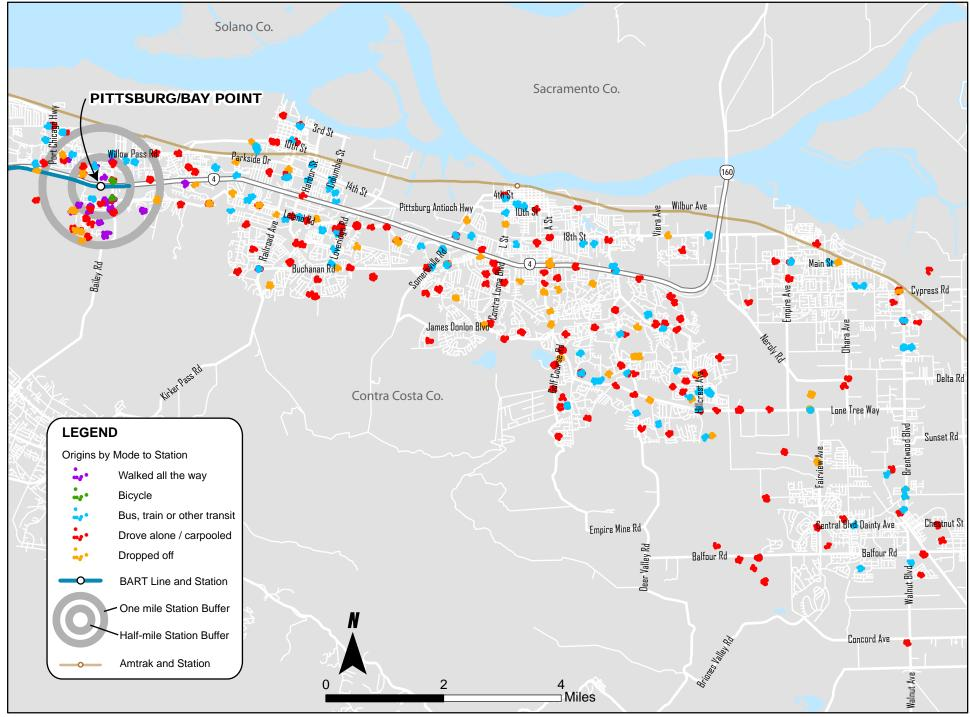
North Berkeley Station: Home Locations of BART Riders by Mode



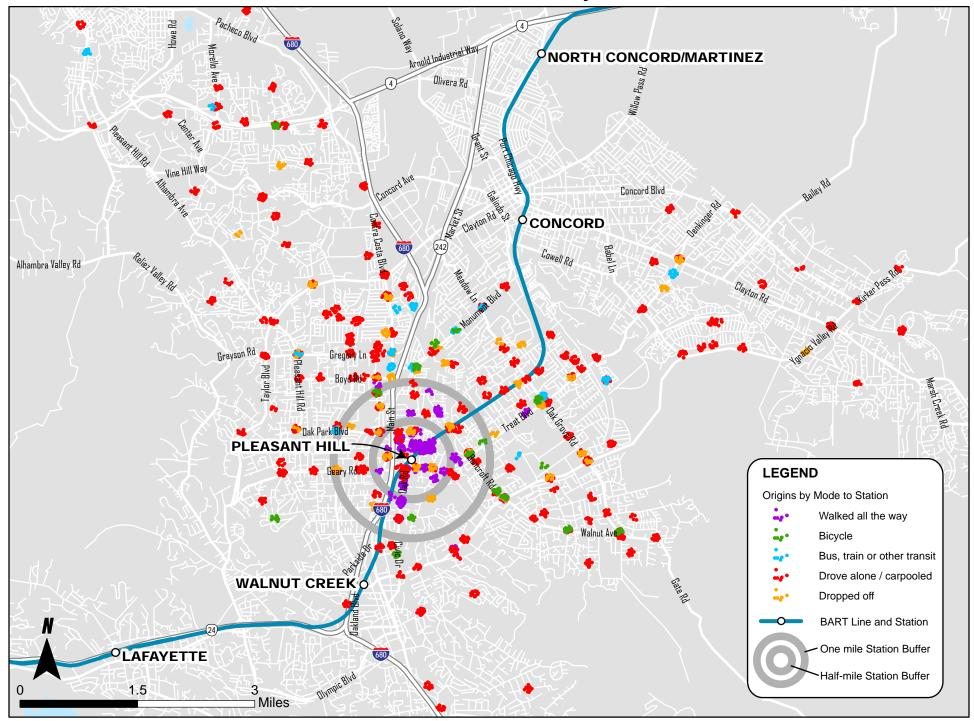
Orinda Station: Home Locations of BART Riders by Mode



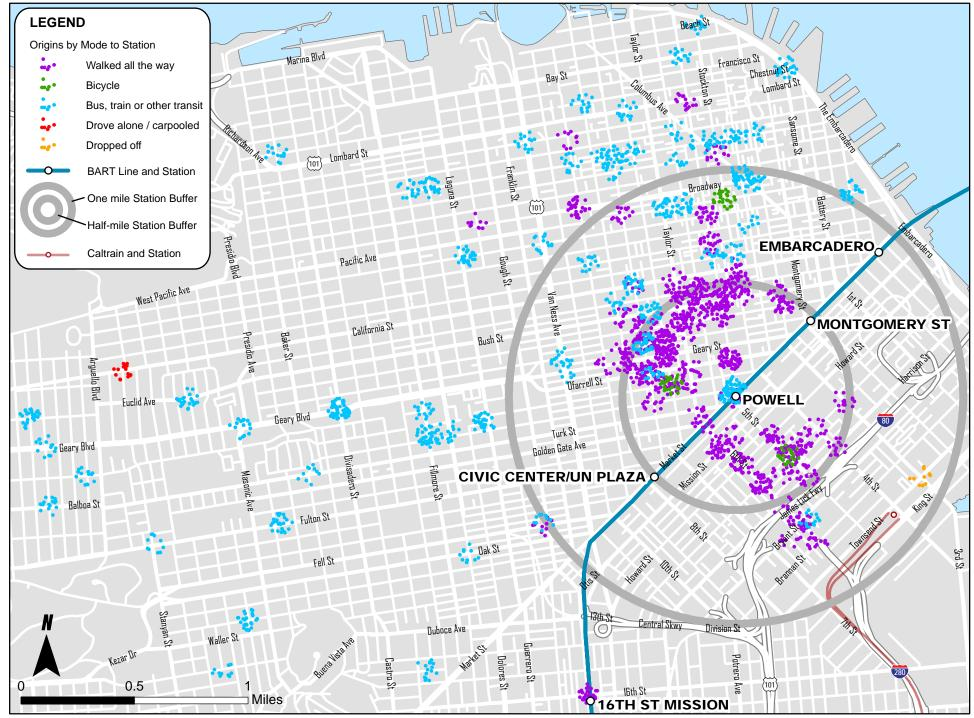
Pittsburg / Bay Point Station: Home Locations of BART Riders by Mode



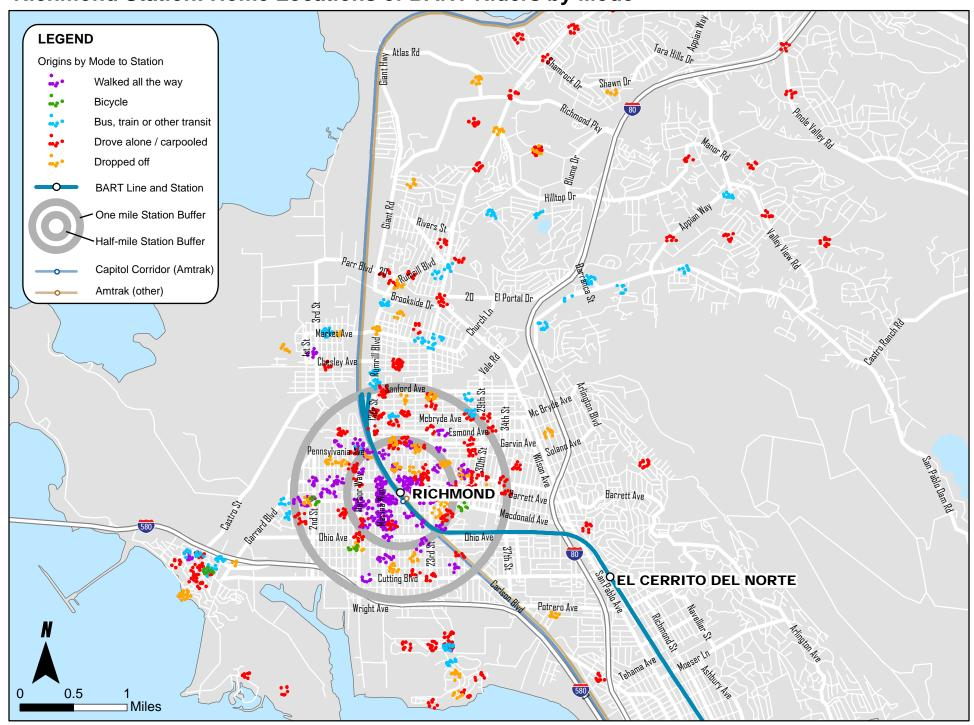
Pleasant Hill Station: Home Locations of BART Riders by Mode



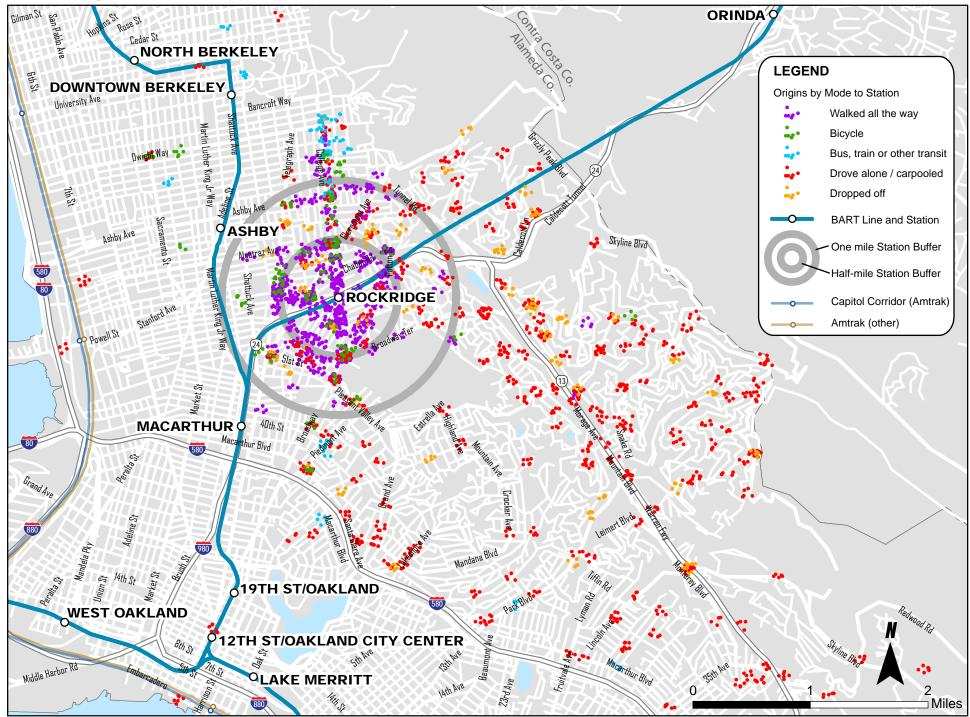
Powell St. Station: Home Locations of BART Riders by Mode



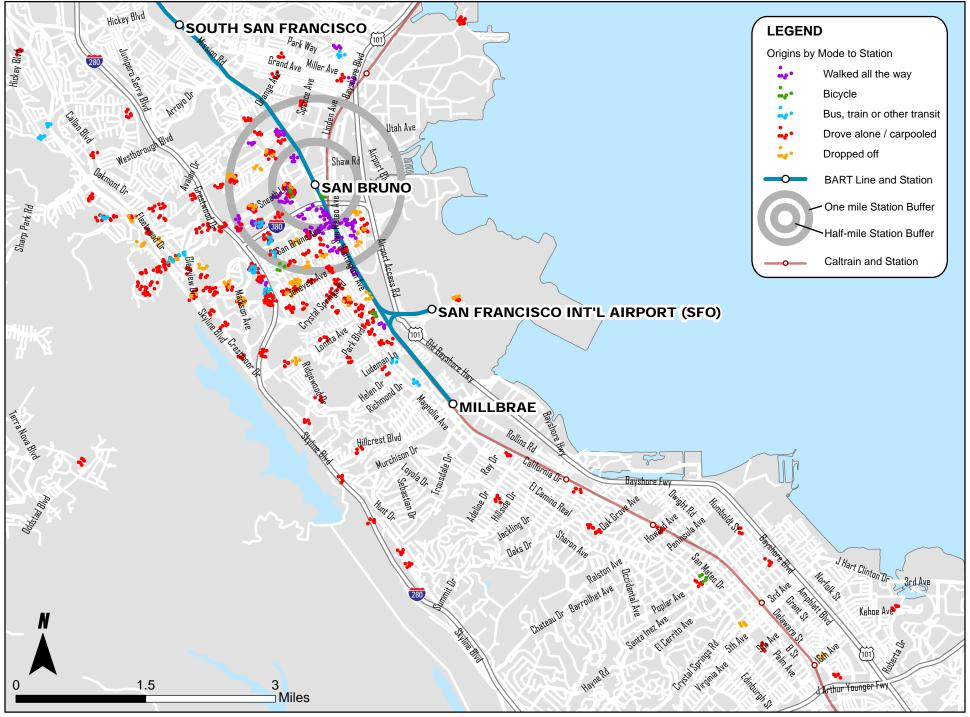
Richmond Station: Home Locations of BART Riders by Mode



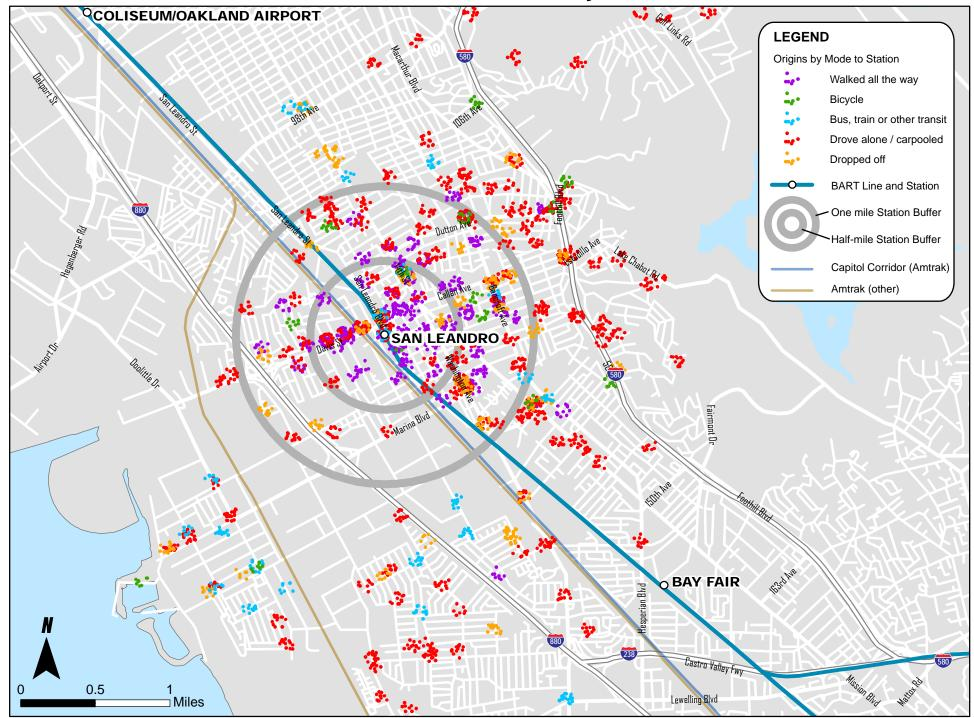
Rockridge Station: Home Locations of BART Riders by Mode



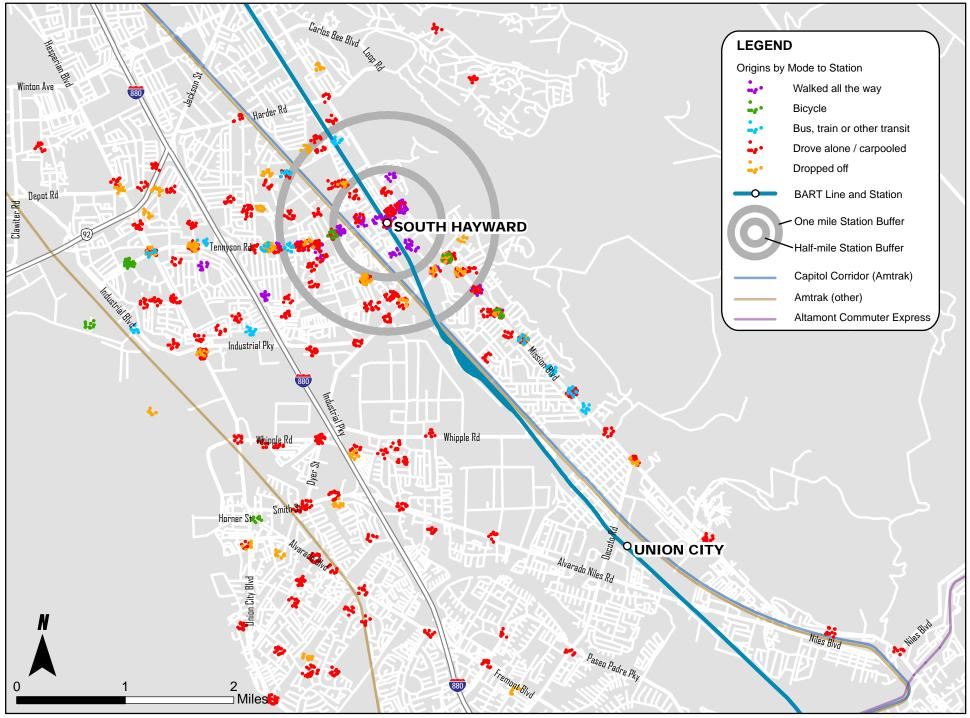
San Bruno Station: Home Locations of BART Riders by Mode



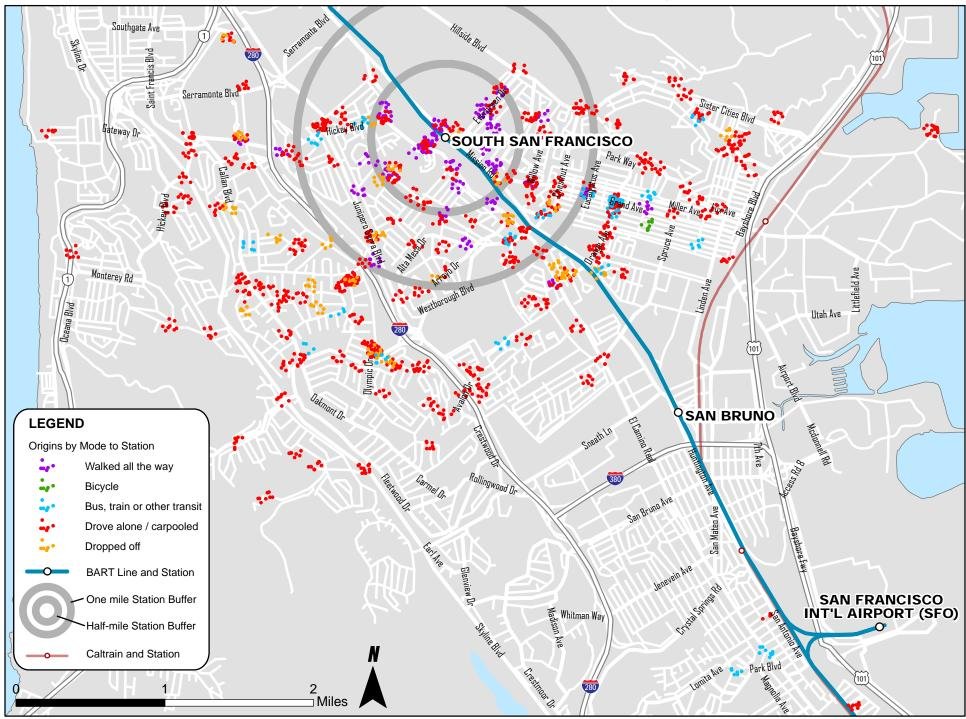
San Leandro Station: Home Locations of BART Riders by Mode



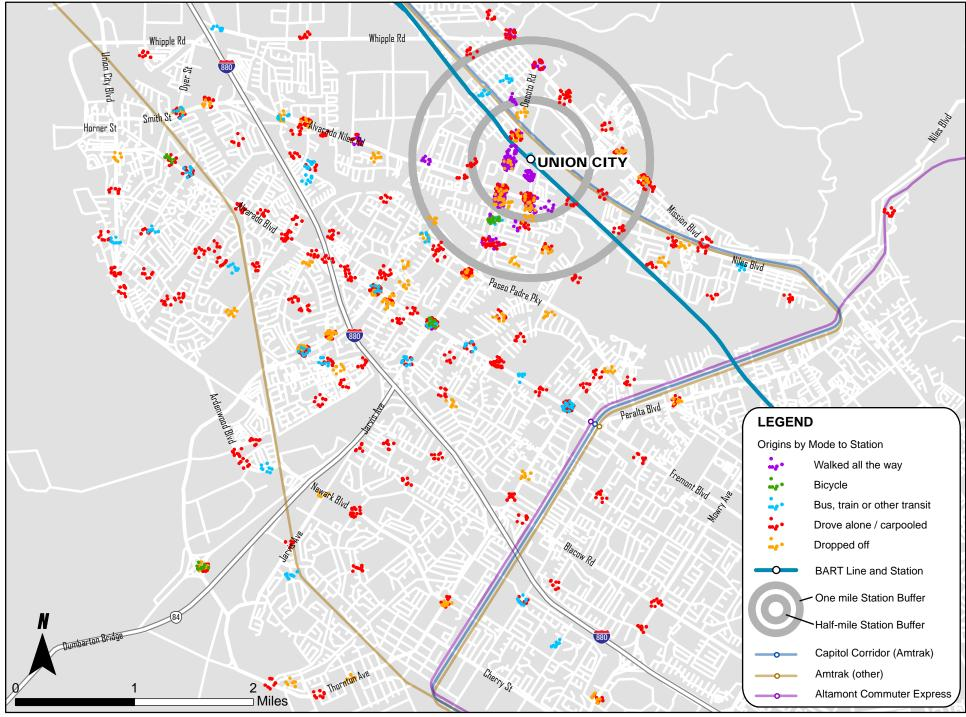
South Hayward Station: Home Locations of BART Riders by Mode



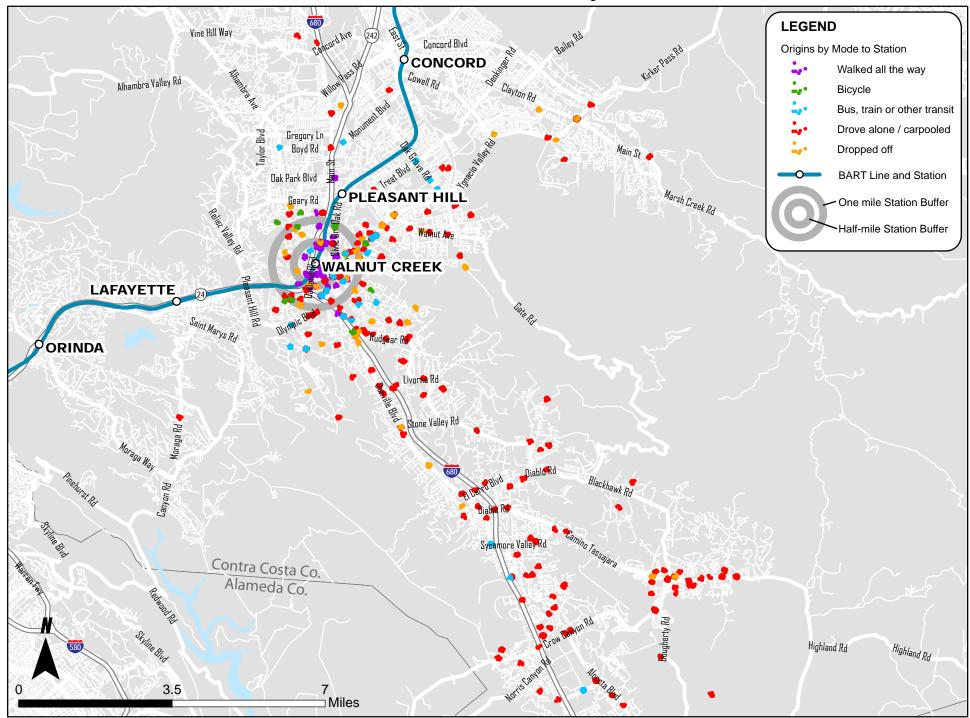
South San Francisco Station: Home Locations of BART Riders by Mode



Union City Station: Home Locations of BART Riders by Mode



Walnut Creek Station: Home Locations of BART Riders by Mode



West Oakland Station: Home Locations of BART Riders by Mode

